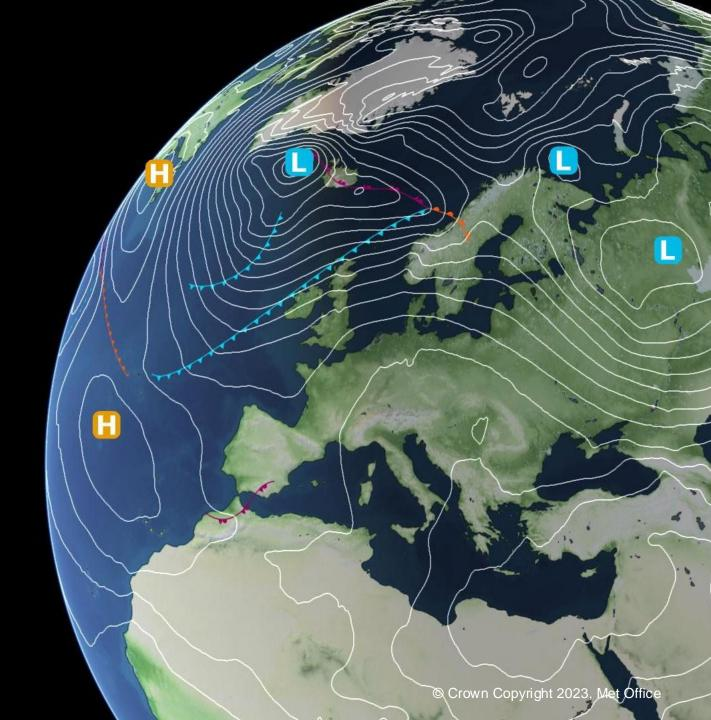


Met Office Weather Warnings

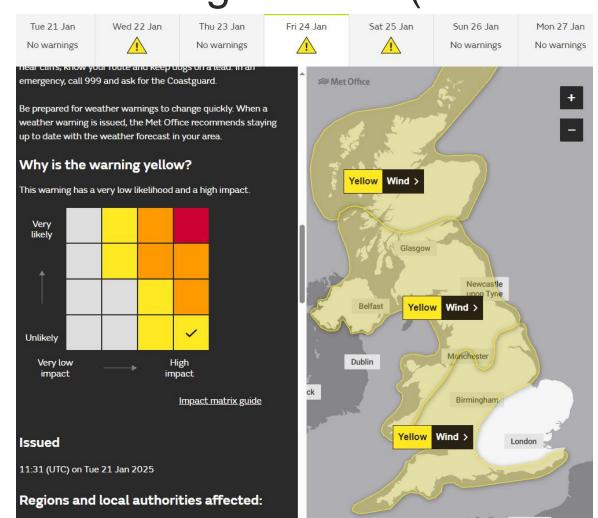
Holly Clements Head of Warnings and Guidance 22 January 2025





# The National Severe Weather Warning Service (NSWWS)

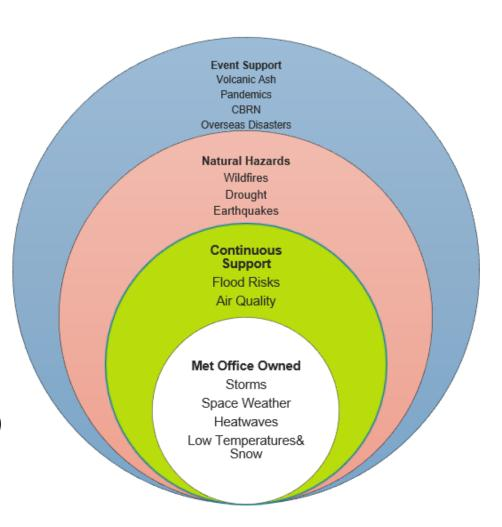
- Impact-based since 2011, using colour coded risk matrix
- Across whole of UK, 24/7 all year round
- Seven days ahead
- 8 different types of weather
- Shared via multiple channels
- Supported by Met Office Civil Contingency Advisors across the UK
- A single service for general public and emergency responders





#### Met Office Resilience Services

- The Met Office is
  - a Category 2 Responder under the Civil Contingencies Act
  - an NSRA risk *owner* (plus critical stake in over 30 others)
  - a Lead Government Department for weather risk assessment and identification
- National Severe Weather Warning Service (NSWWS)
- Civil Contingencies Advisors interaction with local and national resilience groups across the UK
- Hazard Centre services for natural hazards and event support
- Hazard Manager web platform (data, products and warnings)
- Climate services (eg for Local Authorities)
- Three Month Outlook for Contingency Planners



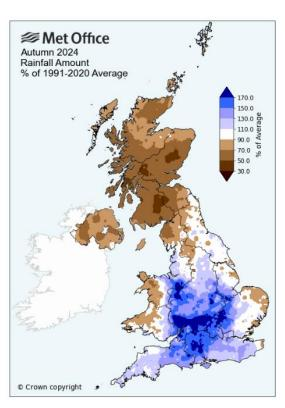


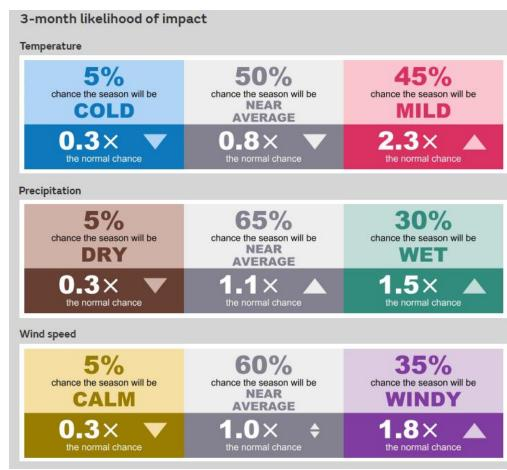


Keeping you safe when it matters the most #StormNames



### Seasonal Resilience Briefings – Winter 24/25



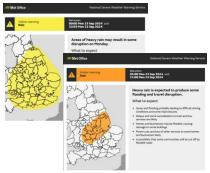


- Jan, Feb and March 3 month forecast indicated higher than average rainfall across central and southern areas in Autumn
- Increased chance of milder, wetter and windier than normal
- Seasonal forecast to 3 month range has very high variability on spatial and temporal scales

\*Latest seasonal forecast for next 3 months is for continued wetter, milder and windier than average.



## Weather warnings this winter 24/25







7 Dec 24 Storm Darragh



5-6 Jan 25





23-24 Nov 24 Storm Bert



31 Dec 24



24-25 Jan 25 Storm Éowyn



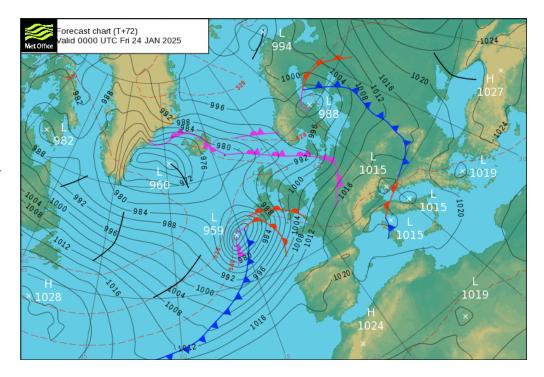


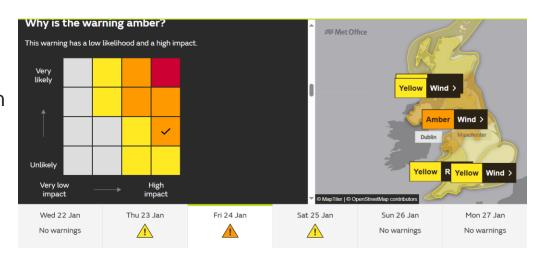
#### Weather outlook:

- Thursday Yellow wind warning low impacts accompanied with squally showers and rain across south west England and Wales
- Frida and Saturday Amber wind warning across Scotland, Northern Ireland, Wales and Northern of England with 60-70mph with 80-90mph exposed coasts
- Low pressure can deepen rapidly and still uncertainty in strength of winds, with low probability for high impacts. Warnings may update as situation progresses in the forecast period

#### Next week and into February:

- Unsettled with further low pressure system with strong winds and rain into Monday and Tuesday. Likely to consider warnings Thursday & Friday for next week.
- Remaining unsettled with low pressure systems dominating weather patterns across UK. Further windy, wet weather with snow in more northern areas expected to continue into February







## NSWWS performance and continuous improvements

- Hot assessment on performance immediately after weather warnings if Medium impacts or above
- Technical forecasting review and post event reports carried out, and if rainfall and flooding we collaborate with flood partners
- Subjective assessment prepared, presented and reviewed by Public Weather Service Secretariat Group (PWS SG) each month.
- NSWWS performance target set by PWS SG and internal Met Office KPI includes;
  - 1) impact level, 2) area affected and 3) validity timing on rolling 3-year average